Town of Buchanan Comprehensive Outdoor Recreation Plan Update

East Central Wisconsin Regional Planning Commission February 13th, 2024





Agenda

- 1. Introductions
- 2. Overview
- 3. Timeline
- 4. Responsibilities
- **5.** Community Engagement Discussion
- 6. Next Steps

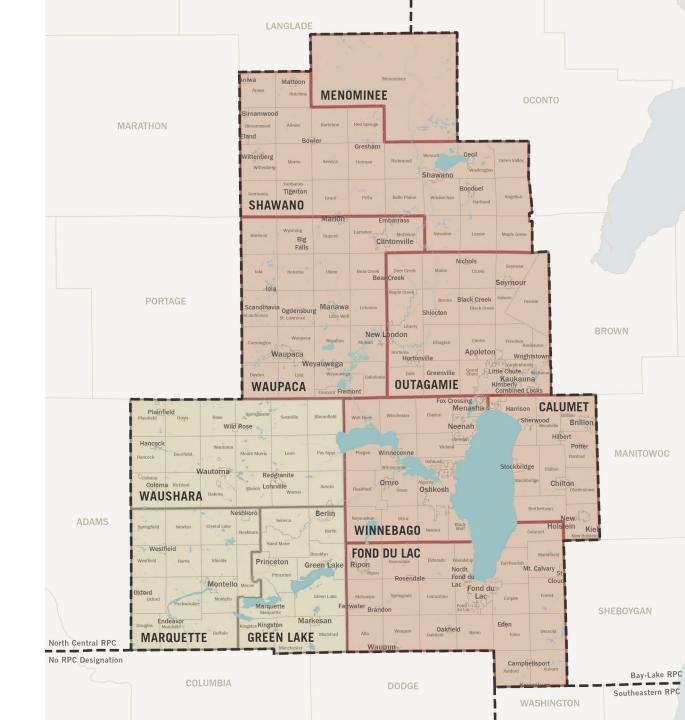




Overview

Who is ECWRPC?

- ECWRPC was established to serve as a coordinating organization between federal, state, and local governments.
- ECWRPC also provides planning services to individual units of government, including:
 - Transportation Planning
 - Water Quality Management Planning
 - Economic Development Planning
 - Comprehensive Planning
 - Comprehensive Outdoor Recreation Planning





Town of Buchanan Comprehensive Outdoor Recreation Plan

Overview

What is a CORP?

- ECWRPC assists local communities with their Comprehensive Outdoor Recreation Plan (CORP) updates to protect, preserve, and enhance the environment now and for future generations.
- They are critical documents that typically include geography, demographics, current conditions inventory, needs assessments for facilities, safe access to park audits, goals, objectives, and a five-year action plan for implementation strategy.



Overview

What is a CORP?

- These plans must be completed every five years to be eligible for <u>Wisconsin</u> <u>Department of Natural Resources</u> <u>Stewardship grants</u> and other funding.
- Stewardship grants fund local park infrastructure, boat ramp facilities, trails and land purchases for parks.
- The Town has adopted 3 previous CORPs.
 - 2009
 - 2013
 - **2018**

Town of Buchanan Comprehensive Outdoor Recreation Plan 2018-2022 Chapter 3: Recreational Resources

CHAPTER 3: RECREATIONAL RESOURCES

RECREATIONAL RESOURCES AND FACILITIES

Natural Resources

The natural resource base is not only a major determinant of potential physical and economic uses of the land, but it also suggests areas that are prime candidates for parkland and other open space uses. Communities that make public management and preservation of these resources a priority are rewarded with an enhanced quality of life for local residents. Among environmental characteristics well worth protecting for open space are topography; scenic vistas; creeks, rivers and other drainage corridors; floodplains; woodlands; wetlands and soils which are unsuitable for most types of intensive land use development. In many cases, private development of these environmentally sensitive areas is strictly regulated to protect the important environmental benefits they provide. (Map 2)

The Town of Buchanan has a topography which can be described as flat to gently rolling. There are several areas of the Town providing for scenic views of the rolling topography, primarily along the eastern border. Wooded areas of the Town are generally found along the Fox River, Garners Creek, Kankapot Creek and other small creeks and tributaries. These areas also provided for wildlife habitat and contain some of the Town's wetland and floodplain areas. For further detail regarding the natural resources found in the Town of Buchanan, see Map 2.

Existing Parks and Facilities

Approximately 67 acres of public parks and 278 special facilities are available to Town of Buchanan residents (Table 4 and Map 1). This acreage includes four parks maintained by the Town of Buchanan or jointly maintained with a neighboring community. School yard acreage comprises about 24.5 acres.

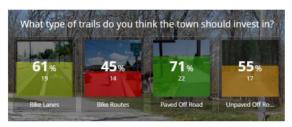
Community Parks

Darboy Community Park. The 17.6 acres
Darboy Community Park was jointly built and is
mutually maintained by the Towns of Buchanan
and Harrison. Facilities available include wooded
trails, asphalt walking trail, soccer fields, two
playground areas and two basketball courts.
There is also a park shelter that is available to the
community that can be rented out. The Towns of
Buchanan and Harrison share all costs for park
maintenance. This park is also the location for
Chickenfest, a large community event held in the
summer which includes live music, rides, vendors,
games and food.



Town of Buchanan Comprehensive Outdoor Recreation Plan 2018-2022 Chapter 4: Recreational Needs

Trail Investments should include more Paved Off-Road and Bike Lanes:

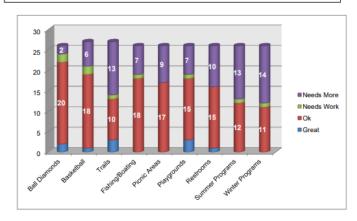


Many comments received stated Emons Road and Eisenhower as well as Railroad Street. More Trails in general was a common statement among survey participants.

Quality of Current Amenities:

According the participants, community members thought trails as well as more programming for summer and winter were needed. The majority felt that all amenities were ok.

Comments: More trails, have restrooms open sooner, need a dog park, more amenities in general, sidewalks for connections. Summer rec items in evenings, parks more equipment, bike trails.



4-16

East Central Wisconsin Regional Planning Commission

Overview

What is a CORP?

- The 2024 Town of Buchanan CORP update will have eight chapters.
 - Introduction*
 - 2. Goals and Objectives*
 - 3. Recreational Resources
 - 4. Recreational Needs
 - 5. Health Needs Assessment
 - 6. Recommendations
 - 7. Action Program
 - 8. Resolution of Adoption*



Timeline

Important Dates & Deadlines

In-Person Parks Committee Meetings

- February 2024
- June 2024
- August 2024
- September 2024

Public Engagement

April – May 2024

Final Plan Review and Adoption

September 2024





Town of Buchanan - Comprehensive Outdoor Recreation Plan (CORP)	2024									
Task Description	Jan	Feb	Mar	Apr	May	June	July	Aug	Sept	Oct
Project Management										
Coordinate with T. Buchanan Staff and Parks Committee										
Inventory and Park Audits										
In-Person Kick Off Meeting										
Community Engagement: Public Engagement and Visioning										
Formulate Survey Questions and Discuss online engagement tool - Social Pinpoint										
Conduct Stakeholder Meetings/Focus Groups										
Analysis of Survey Data										
Needs Analysis and Level of Service: Background										
and Evaluate Existing Conditions										
Compile Demographic and Background Data										
Review Park Inventory Analysis										
Develop level of service analysis by park type										
Vision and Goal Development										
In Person Meeting										
Draft Vision Statement										
Draft Goals and Objectives							<u> </u>			
Identify Key Issues and Opportunities										
Concept Plan, Strategies, and Recommendations:										
Identify Priority Projects, Improvements, and										
Enhancements										
Check-in to Review Draft Recommendations/Action Plan										
Review Draft Concept Maps										
Identification of Future Facilities										
Review Existing Funding										
Identify Alternative Funding Options										
Prioritize Projects										
Plan Implementation: Final Adjustments										
Check-in Meeting										
Draft Maps Completed										
Final Maps Completed										
Plan Review and Adoption: Plan Completion										
Final Draft Plan Development & Review										
In-Person Meeting										
Final Plan Review and Adoption										
	Parks Cmte Mtng			ECWRPC Task			Public Eng	gagement S	Session	

Town of Buchanan CORP Detailed Timeline





Responsibilities

ECWRPC

- Complete park inventory and audits
- Create and facilitate community engagement survey
- Complete needs analysis and level of service analysis
- Identify priority projects, improvements, and enhancements
- Update narratives
 - Chapters 2-7



Responsibilities

Parks Committee

- Update narratives
 - Chapter 1: Introduction
 - Chapter 2: Goals and Objectives
 - Chapter 8: Resolution of Adoption
- Provide input on community engagement survey
- Guide overall plan development
- Review individual plan chapters





Community Engagement Discussion



Traditional Survey



Interactive Map



In-Person Event

Click here for Social Pinpoint



Next Steps

- Compile demographic and background data
- Conduct park inventory and audits
- Formulate survey questions and discuss
 Social Pinpoint site





Questions



Contact Us

- Rachel Roth
 <u>rroth@ecwrpc.org</u>
 920-886-6830
- Joe Stephenson jstephenson@ecwrpc.org 920-886-6832



